



The first 5 years of IPL and IPL-ICL session held on 9 May 2011

Kyoji Sassa Executive Director International Consortium on Landslides (ICL)

11:45-12:00 on 10 May 2011 Ignite Presentation at Market Place, Global Platform 2011 in Geneva

The International Consortium on Landslides (ICL) has served as the thematic platform on landslide risk reduction under *the Hyogo Framework for Action: Building the Resilience of Nations and Communities to Disasters.*

 The International Programme on Landslides (IPL) has been successfully coordinated and implemented jointly by ICL, UNESCO, WMO, FAO, UNISDR, UNU, ICSU, WFEO and IUGS since the 2006 Tokyo Action Plan.



Participants in IPL-ICL Session

Round Table Discussion-towards a dynamic and global development of the International Programme on Landslides CCV Room D on 9 May 2011 in the Global Platform in Geneva

Albania (1): Albania Geological Survey	16. Nepal (1): ICIMOD	Members of
Bulgaria(1): Univ. of Mining & Geo. (in process)	17. Nigeria(1): University of Nigeria	IPL, 4/2011.
1. Cameroon (1): University of BUEA	18. Norway (1): ICG, NGI	Participants
2. Canada (1): Geological Survey of Canada	19. Peru (1): Grudec Ayar,	in Red
3. China (5): China Geological Survey, et al.	20. Russia (5): Moscow State University	
4. Columbia (1): Univ. Nacional de Columbia	Serbia (1): Univ of Belgrade (in process)	
5. Croatia (1): Rijeka Univ. + Zagreb Univ.	21. Slovakia (1): Comenius University	
6. Czech Republic (1): Charles University	22. Slovenia (2): Univ. Ljubljana, Geological Survey	
7. Germany (1) :Technische Univ. Darmstadt	23.South Africa(1): Council for Geoscience	
8. Indonesia (1): Gadjah Mada University	24.Sri Lanka (1): Cent. Eng. Consul. Bur.	
9. India (1): Inst. of Disaster Management	25. Thailand (2): Ministry of Agri, ADPC	
10. Iran (3): Agri. Res. and Edu. Organization etc	26. The Netherland (1): ITC School	
11. Italy (4): University of Firenze, ISPRA, etc	27. Ukraine (1): Inst.Telecom. & Infor.	
12. Japan (6): Kyoto Univ, Japan Landslide Soc.	28. USA (1): US Geological Survey	
13. Korea (1): Korea Inst. (KIGAM)	29. Uzbekistan (1): Institute Hydroingeo	
14. Malaysia (2): Public Works Depart.	30. Vietnam (1): Inst. Transport S & T.	
15. Mexico (1): Institute of Geography, UNAM	UNESCO, WMO, FAO, UNISDR, UNU, ICSU, WFEO, IUGS	



Proposal of a new regional consortium of ICL Latin America Consortium on Landslides (LAC)

Discussion Result (1)

 To strengthen regional network of ICL and IPL <u>through regional Consortium on Landslides</u>
Adriatic-Balkan Consortium on Landslides (ABC)
Latin American Consortium on Landslides (LAC)
ASEAN Consortium on Landslides (ASC)
<u>through a new initiative Landslide School</u>
<u>Network (LSN)</u>

Capacity development activities by ICL members and non-ICL members which are willing to contribute to Landslide risk reduction in the region within the ICL-IPL cooperation network

Discussion Result (2)

- To strengthen social-economical impact by putting Science into Practice for "Building the Resilience of Nations and Communities to Landslide Disasters"
- Stronger link to government and communities through application and implementation science and technology for landslide risk reduction.
- Intensifying landslide risk assessment due to climate change and great tectonic activities like Tohoku earthquake.
- Development of cooperation of IPL with many of other Programmes directly and indirectly related to landslides.

Discussion Result (3)

- ICL was established in Kyoto to create IPL on 21 January 2002 with participants from UNESCO, UNISDR, WMO, FAO, with supports from the Government of Japan.
- The 10th Anniversary of ICL will be organized in Kyoto on 18-21 January 2012 including symposia on IPL projects, the planning of WLF-3 in Beijing 2014, and another Round Table Discussion to make a strategy for the next decade
- Group of ICL and IPL will gather to further develop the discussion of this IPL-ICL session at the 10th anniversary of ICL in Kyoto in January 2012.

Global Network of IPL web: http://www.iplhq.org/

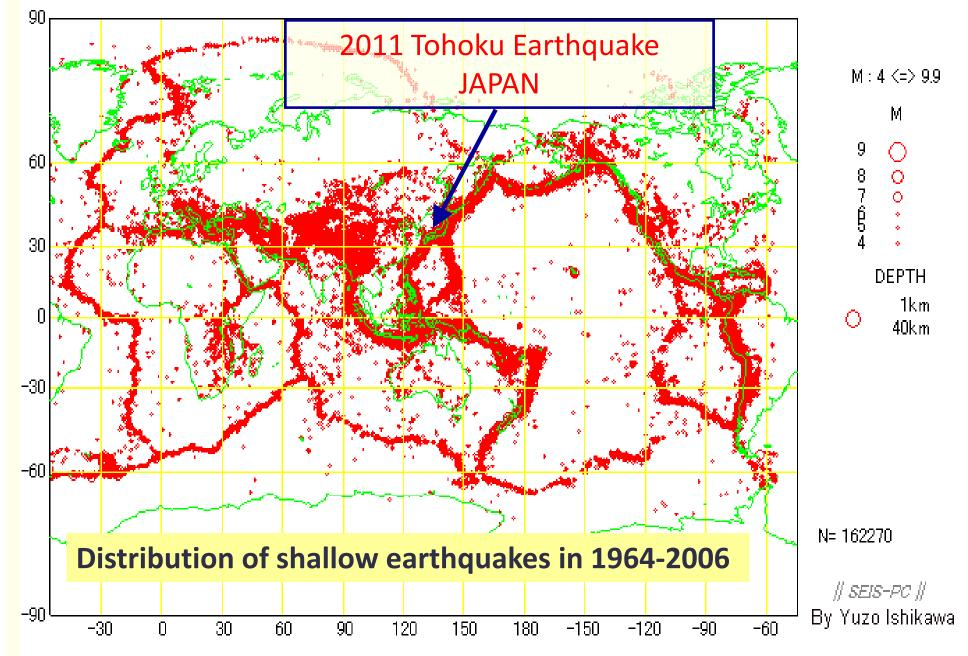


Global Network of IPL may be promoted through Journal, IPL Projects, WCOE, WLF and New Initiatives of:

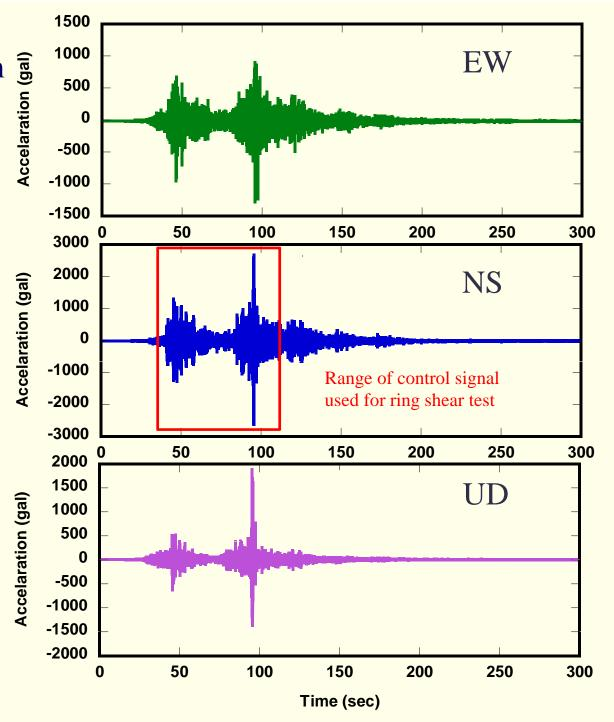
- 1. Establishment of the Regional Consortium on Landslides, such as Adriatic-Balkan, Latin-American, ASEAN etc.
- 2. Development of Landslide School Network with ICL and Non-ICL organizations
- 3. Creating World Reports on Landslides (Database easily uploaded by ICL-IPL members) within new IPL WEB http://www.iplhq.org/

An Example of IPL (IPL-157) in cooperation with IODP Exp 333 Risk Assessment Technology of Earthquake Induced On-land and Submarine Megaslides

- Risk assessment of large-scale submarine landslides
- by a new undrained dynamic loading ring shear tests developed by IPL
- on a sample drilled by IODP in the Nankai Trough, Japan
- Using the 2011 Tohoku earthquake strong motion record as well as the cyclic loading test.




The MaximumTobokuTohokuEarthquakeBarthquakeHecord atMYG004Hecord at



The undrained dynamic loading ring shear apparatus for landslide dynamics developed in 1996 by 1 million USD (Right)

Portable ring shear apparatus (0.1 million USD) under development by the Croatia-Japan Joint project (IPL-161) in 2010. A doctoral student invited from Croatia is handling it at the initial test (Left and Center)







Wishing Further Development of Global Network of IPL from Usoy landslide dam in Tajikstan.

Usoy landslide source area

Usoy landslide dam

Sarez lake

Triggered by 1911 earthquake in Tajikstan Volume of landslide: 1.1 billion m 3. The Dam Crest is 567 m.