

World Landslide Forum 3

Landslide Risk Mitigation: Toward a Safer Geo-Environment

Sponsors:

Global Promotion Committee of the International Programme on Landslides (IPL)

Ministry of Land and Resources, the P. R. China (MLR)

Organizers:

International Consortium on Landslides (ICL) China Geological Survey (CGS)



Date: 2-6 June 2014

Venue: China National Convention Center, Beijing, China

Website: www.wlf3.org



World Landslide Forum 3

2-6 June 2014, Beijing

Important Dates:

Preliminary registration and deadline for 31 May 2013

abstract submission

31 August 2013 Deadline for submission of full papers

28 February 2014 Deadline for application for exhibit space

2 June 2014 **On-site registration for the Forum**

Website: www.wlf3.org

CONTENTS

SPONSORS	4
ORGANIZERS	4
OBJECTIVES	4
INVITATION FROM THE THIRD WORLD LANDSLIDE FORUM	5
MESSAGE FROM EXECUTIVE DIRECTOR AND PRESIDENT OF INTERNATIONAL	Ĺ
CONSORTIUM ON LANDSLIDES (ICL)	6
CONGRESS ORGANIZING COMMITTEE	7
CONGRESS SECRETARIAT	8
SCIENTIFIC COMMITTEE	<u>9</u>
GENERAL THEMES AND SESSIONS14	<u>4</u>
CONGRESS SCHEDULE	8
CONGRESS VENUE	9
SUBMISSION OF ABSTRACT AND PAPER2	<u>0</u>
EXHIBITION2	<u>1</u>
ACCOMMODATION2	<u>2</u>
POST-FORUM FIELD TRIPS22	2
CONFERENCE FEE <u>3</u>	0
ON-LINE REGISTRATION <u>3</u>	<u>0</u>
METHOD OF PAYMENT3	0
CORRESPONDENCE ADDRESS	1

SPONSORS

1. Global Promotion Committee of the International Programme on Landslides (IPL), including:

International Consortium on Landslides (ICL)

United Nations Educational, Scientific and Cultural Organization (UNESCO)

World Meteorological Organization (WMO)

Food and Agriculture Organization (FAO)

United Nations International Strategy for Disaster Reduction (UNISDR)

United Nations University (UNU)

International Council of Scientific Unions (ICSU)

World Federation of Engineering Organizations (WFEO)

International Union of Geological Sciences (IUGS)

2. Ministry of Land and Resources, P. R. China

ORGANIZERS

International Consortium on Landslides (ICL) China Geological Survey (CGS)

Co-Organizers

International Association for Engineering Geology and the Environment (IAEG)

International Society for Rock Mechanics (ISRM)

International Society for Soil Mechanics and Geotechnical Engineering (ISSMGE) *

International Association of Hydrogeologists (IAH) *

China Society of Geosciences (CSG)

National Natural Science Foundation of China (NNSFC)

China Association of Geological Disaster Prevention (CAGDP)

Chinese Academy of Sciences (CAS)

Chinese Academy of Geosciences (CAGS)

China Institute of Geo-Environment Monitoring (CIGEM)

Northeast Forestry University, China

Chengdu University of Technology (CDUT)

China University of Geosciences (CUGS)

Chang'an University

*under request

OBJECTIVES

World Landslide Forum 3 aims to provide an information and academic exchange platform for landslides researchers and practitioners. It creates an opportunity to promote worldwide cooperation and to share new theories, technologies and methods in the fields of landslide survey/investigation, monitoring, early warning, prevention and emergency management. The purpose of the Forum is to present the achievements in landslide risk reduction in promoting the sustainable development of society.

INVITATION TO THE WORLD LANDSLIDE FORUM 3

Dear Friends,

As the Chairman of the Organizing Committee of World Landslide Forum 3, I warmly invite you to attend the Forum to be held in Beijing, China, June 2~6, 2014. World Landslide Forum 3 is sponsored by the Global Promotion Committee of the International Programme on Landslides (IPL) and the Ministry of Land and Resources, the People's Republic of China (MLR, PRC), and organized by the International Consortium on Landslides (ICL) and China Geological Survey (CGS).

World Landslide Forums bring together government officials, scholars, international research and development communities, NGO representatives and numerous segments of the private industries to present their latest results on geo-hazard mitigation, especially, on landslide disaster risk reduction and to exchange ideas on how to improve geo-environment safety around the world.

It will become a phenomenal event for geo-hazard prevention because of its unique opportunity for professionals from all over the world to learn from each other on geo-hazard mitigation.

We will do our utmost to make World Landslide Forum 3 one of the best and most successful to date, and we believe that all delegates will find their participation both professionally rewarding and personally enjoyable.

The post-forum field trips offer participants three choices. Each choice is designed to enable its participants to better understand landslide disasters and disaster-mitigation efforts in China, and to enjoy the oriental scenery and the harmonious coexistence of ancient civilization and modern culture.

I look forward to seeing you in Beijing in 2014!

WANG Min
Vice Minister, Ministry of Land and Resources
President, China Geological Survey

MESSAGE FROM

THE INTERNATIONAL CONSORTIUM ON LANDSLIDES (ICL)

Dear Colleagues for Landslide Risk Reduction,

On behalf of the International Consortium on Landslides (ICL) and the Global Promotion Committee of International Programme on Landslides (IPL), we invite you to World Landslide Forum 3 in Beijing in 2-6 June 2014.

ICL was established to promote research and capacity development for landslide risk reduction through the cross-disciplinary and multilateral cooperation as an international non-profit making scientific organization on 21 January 2002. It founded the first international full color scientific journal "Landslides": *Journal of the International Consortium on Landslides* in 2004. The journal (2011 impact factor 2.216) will develop from quarterly to a bimonthly journal at its 10th anniversary in January 2013.

ICL has founded the International Programme on Landslides (IPL) and the IPL Global Promotion Committee (IPL-GPC) adopting the 2006 Tokyo Action Plan – *Strengthening research and learning on landslides and related earth-system disasters for global risk preparedness* together with UNESCO, WMO, FAO, UNISDR, UNU, ICSU, and WFEO on 20 January 2006. World Landslide Forums (WLF) are triennial mainstream conferences of ICL and IPL-GPC gathering scientists, stakeholders, policy makers and industry dealing with the management of landslide risk. The first WLF was organized at the United Nations University, Tokyo in 2008 with 430 participants from 48 countries, the second WFL was organized at the Food and Agriculture Organization of the United Nations, Rome, in 2011 with 864 participants from 63 countries. WLFs have contributed to the UN-wide actions in disaster and vulnerability reduction, driven by the United Nations International Strategy for Disaster Reduction (ISDR).

ICL and IPL Global Promotion Committee invite all colleagues from scientists, engineers, officers from UNs, governments and local authorities, and people from the private sector and civil society organizations to World Landslide Forum 3 in Beijing, 2014 to jointly create a safer geo-environment in the world.

Kyoji SASSA

Executive Director of ICL

Myof Sussa

Paolo CANUTI
President of ICL

ORGANIZING COMMITTEE

Honorary Chairpersons

Shaoshi XU (Minister, Ministry of Land and Resources, P. R. China)

Irina BOKOVA (Director General of UNESCO) *

Margareta WAHLSTRÖM (Special Representative of the United Nations Secretary-General for Disaster Risk Reduction)*

José GRAZIANO DA SILVA (Director-General of FAO)*

Michel JARRAUD (Secretary-General of WMO)*

Konrad OSTERWALDER (Rector of UNU)*

Yuan Tseh LEE (President of ICSU)*

Adel Al-KARAFI (President of WFEO)*

Roland OBERHAENSLI (President of IUGS)*

*under request

Chairpersons

Min WANG (Vice Minister, Ministry of Land and Resources; President, China Geological Survey)

Paolo CANUTI (President, International Consortium on Landslides)

Kyoji SASSA (Executive Director, International Consortium on Landslides)

Members

International members

Irasema ALCANTARA-AYALA (ICL Vice President, Coordinator of ICL Latin-American Network, UNAM, Mexico)

Walter J. AMMANN (President, Global Risk Forum, Switzerland)

NMSI ARAMBEPOLA (Coordinator of ICL South-East Asia Network, Thailand)

Giuseppe ARDUINO (UNESCO, Jakarta Office)

Peter BOBROWSKY (President of the Geological Association of Canada, Canada)

Salvano BRICENO (Science Committee Chair of Integrated Research for Disaster Risk (IRDR), ICL Senior Advisor)

Wolfgang EDER (Technical Advisor of ICL, Germany)

Maryam GOLNARAGHI (Chief of Disaster Risk Reduction Programme, WMO)

John HARDING (Head, Policy and Practice Unit, UNISDR)

Srikantha HERATH (Institute for Sustainability and Peace, the United Nations University, Tokyo, Japan)

Yukio HIMIYAMA (Vice President, International Geographical Union (IGU), Japan)

Daisuke HIGAKI (President of the Japan Landslide Society, Japan)

Thomas HOFER (Specialist on watershed management and mountain development, Forestry Department of FAO, Italy)

Yumio ISHII (Chair of Committee on Disaster Risk Management, WFEO)

Alik ISMAIL-ZADEH (Secretary General, International Union of Geodesy and Geophysics (IUGG), Germany/Russia)

Blanca JIMENEZ-CISNEROS (Director, Division of Water Science, UNESCO)

Marko KOMAC (Vice President of International Union of Geological Sciences (IUGS),

Slovenia)

Peter LYTTLE (Leader of WCoE 2011-2014, Coordinator, Landslide Hazard Programme of U.S. Geological Survey)

Claudio MARGOTTINI (ICL Vice President, ISPRA, Italy)

Alexandros MAKARIGAKIS (Chief of Unit a.i. Cross-Cutting Thematic Unit on Natural Disasters of UNESCO)

Snježana MIHALIĆ ARBANAS (Coordinator of ICL Adriatic-Balkan Network, Croatia)

Luciano PICARELLI (Chair, Joint Technical Committee 1 – Natural Slopes and Landslides, Italy)

Jane E. ROVINS (Executive Director, Integrated Research on Disaster Risk (IRDR), International Programme Office, China)

Badaoui ROUHBAN (IPL Advisor, Former Director, Section for Disaster Reduction, UNESCO)

Kaoru TAKARA (ICL Vice President, Coordinator of ICL North-Asia Network, Kyoto University, Japan)

Avinash TYAGI (Director, Hydrology and Water Resources Department of WMO, Switzerland)

Steven WILSON (Executive Director of ICSU)

(some under request)

Local Members

Fengiun GUAN (Director, Department of Geo-Environment, MLR)

Jinwu HOU (Director, China Institute of Geo-Environment Monitoring)

Jianjun JIANG (Director, Department of International Cooperation and Science and Technology, MLR)

Tingshan TIAN (Deputy Director, China Institute of Geo-Environment Monitoring)

Yan WANG (Deputy President, China Geological Survey)

Chuanping YANG (President, Northeast Forestry University, China)

Ziran ZHONG (Chief Geologist, Ministry of Land and Resources (MLR))

Lixin ZHU (Deputy Director, Chinese Academy of Geological Science)

CONGRESS SECRETARIAT

Secretary Generals

Dongguang WEN (Director, Department of Hydrogeology and Environmental Geology, China Geological Survey)

Yueping YIN (Vice President, International Consortium on Landslides; Chief Geologist, Center of Geological Hazard Emergency, MLR)

Deputy Secretary Generals

Qin BAI (Deputy Director, Department of Science and Technology and Foreign Affairs, China Geological Survey)

Ying GUO (Northeast Forestry University, China)

Aibing HAO (Deputy Director, Department of Hydrogeology and Environmental Geology

Department, China Geological Survey)

Changyun LIAN (Director, Department of Science and Technology and Foreign Affairs, China Geological Survey)

Jun MA (Deputy Director, China Institute of Geo-Environment Monitoring)

Members

Hongqi CHEN (Director, Division of Geological Hazard Emergency Survey, China Institute of Geo-Environment Monitoring)

Shijin JIANG (Division Chief, Department of Science and Technology and Foreign Affairs, China Geological Survey)

Tiefeng LI (Division Chief, Department of Hydrogeology and Environmental Geology, China Geological Survey)

Xiaochun LI (Deputy Chief, Department of Hydrogeology and Environmental Geology, China Geological Survey)

Yongzheng MA (Division Chief, Department of Foreign Affairs, Ministry of Land and Resources)

Zili XIONG (Division Chief, Department of Geological Environment Department, Ministry of Land and Resources)

Peixuan XUE (Division Chief, Department of Geological hazards Office of Geological Environment, Ministry of Land and Resources)

Pinggen ZHOU (Deputy Chief Geologist, China Institute of Geo-Environment Monitoring)

SCIENTIFIC COMMITTEE

Chairperson

Yueping YIN (Vice President of International Consortium on Landslides; Chief Geologist, Center of Geological Hazard Emergency, MLR)

Vice Chairpersons

Peter BOBROWSKY (Leader of WCoE¹ 2011-2014, Geological Survey of Canada, Canada)

Xiating FENG (President, International Society of Rock Mechanics)

Runqiu HUANG (Vice President of International Association of Engineering Geology and the Environment; Director, the National Key Laboratory of Geological Hazards and Environment Protection)

Chuanzheng LIU (Member of Expert Group, Natural Disaster Reduction Committee of the State Council)

Yuan LIU (Head, Office of Geological Hazards Prevention in the Three Gorges Reservoir, MLR)

Claudio MARGOTTINI (Chair of World Landslide Forum 2, Italy)

Fawu WANG (Shimane University, Japan)

Advisory Members

R.K. BHANDARI (Varnes Medal² Recipient, 2012, Former Director of the Central Building Research Institute, India)

Christophe BONNARD (PBBG S.A., Lausanne, Switzerland)

Zuyu CHEN (Member of Chinese Academy of Science, China Institute of Water Resource and Hydropower Research)

David CRUDEN (Varnes Medal Recipient, 2008, University of Alberta, Canada)

Masami FUKUOKA (Varnes Medal Recipient, 2005, University of Tokyo, Japan)

Edward DERYBYSHIRE (Varnes Medal Recipient 2007, University of Leicester, UK)

Richard M. IVERSON (United States Geological Survey - Vancouver, WA, USA)

Chack Fan LEE (Member of Chinese Academy of Engineering, The University of Hong Kong, China)

Zaiguan LIN (Varnes Medal Recipient, 2010, NW Research Institute of Engineering Investigation & Design, China)

Paul MARINOS (University of Athens, Greece)

Norbert MORGENSTERN (Varnes Medal Recipient, 2007, University of Alberta, Canada)

Robert L. SCHUSTER (Varnes Medal Recipient, USA)

Sijing WANG (Member of Chinese Academy of Engineering, Institute of Geology and Geophysics, Chinese Academy of Sciences)

Yingren ZHENG (Member of Chinese Academy of Engineering, Logistical Engineering University, China)

¹WCOE 2011-2014 is one of 15 World Centres of Excellence on Landslide Risk Reduction identified at WLF2 through endorsement from the independent panel of experts and approval by the IPL Global Promotion Committee. Each WCOE has its specific activity for 3 years between WLF2 and WLF3.

²The Varnes Medal is the highest award commemorating the late David Varnes (U.S. Geological Survey) provided by the International Consortium on Landslides at the annual session of the board of representatives of ICL for his contribution to landslide research, and development of technology, and education.

International Programme Committee

Biljana ABOLMASOV University of Belgrade, Faculty of Mining and Geology, Serbia

Irasema Coordinator of ICL Latin American Network, Leader of WCoEs

ALCANTARA-AYALA 2011-2014, Institute of Geography, UNAM, Mexico

Kyril ANGUELOV University of Mining and Geology "St. Ivan Rilski", Sofia, Bulgaria

NMSI ARAMBEPOLA

Coordinator of ICL South-East Asia Network, Asian Disaster

Preparedness Center (ADPC), Thailand

Željko ARBANAS Faculty of Civil Engineering University of Rijeka, Croatia

Guillermo Avila

ALVAREZ

Universidad Nacional de Colombia, Colombia

Giovanni BARLA Politecnico di Torino, Italy

Rex BAUM U. S. Geological Survey, USA

Peter BOBROWSKY Geological Survey of Canada, Canada

Marc-André BRIDEAU The University of Auckland, New Zealand

Raul CARRENO Grudec AYAR, Peru

Nicola CASAGLI Leader of WCoE 2011-2014, University of Firenze, Earth Sciences

Department, Italy

Leonardo CASCINI University of Salerno, Italy

Filippo CATANI University of Firenze, Earth Sciences Department, Italy Jose CEPEDA Norwegian Geotechnical Institute - NGI, Oslo, Norway

José CHACON University of Granada, Spain

Byung-Gon CHAE Korea Institute of Geoscience and Mineral Resources, Korea

Jordi COROMIMAS Department of Geotechnical Engineering and Geosciences. UPC, Spain

Institute of Mountain Hazards and Environment, Chinese Academy of

Peng CUI Sciences, China

Rejean COUTURE Geological Survey of Canada

Giovanni Battista

Wolfgang EDER

CROSTA University Milano Bicocca, Italy

AA Virajh DIAS Central engineering consultancy bureau, Sri Lanka
Van Tien DINH Institute of Transport Science and Technology, Vietnam

Do Minh DUC VNU University of Science, Faculty of Geology, Hanoi, Vietnam

Technical Advisor of ICL, Former Director of Earth Science of

UNESCO, Germany

Luis EVELINE Universidad Politécnica de Ingeniería, Honduras

Teiku Faisal FATHANI Gadjah Mada University, Indonesia

Hiroshi FUKUOKA Kyoto University, Japan

Marten GEERTSEMA BC Forest Service, Prince George, BC Canada

Barla GIOVANNI Politecnico di Torino, Italy
Candan GOKCEOGLU Hacettepe University, Turkey
Thomas GLADE University of Vienna, Austria

Jerome V. DE GRAFF

Department of Earth and Environmental Sciences California State

University, Fresno, USA

Fausto GUZZETTI CNR - Consiglio Nazionale delle Ricerche, Perugia, Italy

Hans Balder HAVENITH University of Liege, Belgium

Che HASSANDI Slope Engineering Branch, Public Works Department of Malaysia

Bin HE Disaster Prevention Research Institute, Kyoto University, Japan

Institute for Sustainability and Peace, the United Nations University,

Srikantha HERATH
Tokyo, Japan

Javier HERVAS Joint Research Centre (JRC), European Commission, Italy

Ken HO Hong Kong Geotechnical office, China

Yang HONG University of Oklahoma, USA

Oldrich HUNGR The University of British Columbia, Canada Sangjun IM Korean Society of Forest Engineering, Korea

Michel JABOYEDOFF University of Lausanne, Switzerland

Dwikorita KARNAWATI Leader of WCoE 2011-2014, Coordinator of ICL Capacity

Development Network, Gadjah Mada University, Indonesia

Rolf KATZENBACH Institute and Laboratory of Geotechnics, Technische Universität

Darmstadt, Germany

Jan KLIMEŠ Institute of Rock Structure and Mechanics, Czech Academy of

Sciences, Prague, Czech Republic

Marko KOMAC Geological Survey of Slovenia (GeoZS), Slovenia.

Kazuo KONAGAI University of Tokyo, Japan Oliver KORUP Universität Potsdam, Germany

Gabriel LEGORRETA Institute of Geography, National Autonomous University of Mexico

PAULIN (UNAM), Mexico

Xiaochun LI China Geological Survey, China

Renato de LIMA CENACID-Universidade Federal do Paraná, Brazil Ko-Fei LIU National Taiwan University, Chinese Taipei

Simon LOEW ETH Zurich, Switzerland

Shu-hei MAK Geotechnical Engineering Office (former deputy head), Hong Kong,

China

Mohammadreza International Institute of Earthquake Engineering and

MAHDAVIFAR Seismology(IIEES)

Coordinator of ICL Landslides and Cultural & Natural Heritage

Claudio MARGOTTINI Network, ISPRA-Italian Institute for Environment Protection and

Research

Hideaki MARUI Leader of WCoE 2011-2014, Niigata University, Japan Sumio MATSUURA Forestry and Forest Product Research Institute, Japan

Mauri MCSAVENEY GNS Science, New Zealand

Snježana Coordinator of ICL Adriatic-Balkan Network, University of Zagreb,

MIHALIĆ-ARBANAS Faculty of Mining, Geology and Petroleum Engineering, Croatia

Leader of WCoE 2011-2014, and Coordinator of ICL Landslide

Matjaž MIKOŠ Monitoring and Warning Network, University of Ljubljana, Faculty of

Civil and Geodetic Engineering (ULFGG), Slovenia

Toyohiko MIYAGI Tohoku Gakuin University, Sendai, Japan

Hormoz MODARESSI BRGM, Orléans, France

Farrokh NADIM

Leader of WCoE 2011-2014, International Centre for Geohazards

(ICL) in Oslo, Norway

Osamu NAGAI International Consortium on Landslides, Japan

Hirotaka OCHIAI Forestry and Forest Products Research Institute, Tsukuba, Japan

Igwe OGBONNAYA University of Nigeria, Nsukka, Nigeria

Yasuhiko OKADA Forestry and Forest Products Research Institute, Tsukuba, Japan

Leader of WCoE 2011-2014, and Coordinator of ICL Landslide Risk

Surya PARKASH Management Network, National Institute of Disaster Management,

New Delhi, India

Luciano PICARELLI Second University of Napoli, Italy
Mihail POPESCU Illinois Institute of Technology, USA

Saiwanee PRACHANSRI Ministry of Agriculture and Cooperatives, Land Development

Department, Thailand

Gabrielle University of Rome "La Sapienza", Rome, Italy

SCRASCISA-MUGNOZ

ZA

Zieaoddin SHOAEI Agricultural Research and Education Organization (AREO), Iran

Vern SINGHROY Canada Centre for Remote Sensing, Ottawa, Canada

Michal STRASSER ETH Zurich, Switzerland

Alexander STROM Leader of WCoE 2011-2014, JSC Hydroproject Institute, Russia

Kaoru TAKARA Coordinator of ICL North-East Asia Network, Kyoto University, Japan

Binod TIWARI California State University, USA Ikuo TOWHATA University of Tokyo, Japan

Paolo TOMMASI National Research Council, Italy

Roger URGELES Institute of Marine Sciences (CSIC), Barcelona, Spain

Pasquale Lino VERSACE Università della Calabria, Italy

Vit VILIMEK

Leader of WCoE 2011-2014, Charles University, Faculty of Science,

Czech Republic

Jan VLCKO Comenius University, Slovakia Akihiko WAKAI Japan Landslide Society, Japan

Baolin WANG Geological Survey of Canada, Canada

Wei SHAN Coordinator of ICL Landslides in Cold Regions Network, Northeast

Forestry University, China

Fawu WANG Shimane University, Japan

Huabin WANG Huazhong University of Science & Technology, Wuhan, China

Baoping WEN China University of Geosciences

Cees van WESTEN

International Institute for Geo-Information Science and Earth

Observation (ITC), Netherlands

Mike WINTER Transport Research Laboratory, Edinburgh, UK

Yasuhiro YAMADA Kyoto University, Japan Hiromitsu YAMAGISHI Ehime University, Japan

(some conveners under request)

International Editorial Committee

Kyoji SASSA (Chair) (International Consortium on Landslides)

Željko ARBANAS (Faculty of Civil Engineering University of Rijeka, Croatia)

R. K. BHANDARI (Consultant, India)

Hiroshi FUKUOKA (Disaster Prevention Research Institute, Kyoto University, Japan)

Bin HE (Disaster Prevention Research Institute, Kyoto University, Japan)

Lynn HIGHLAND (U.S. Geological Survey, USA)

Ken HO (Hong Kong Geotechnical office, China)

Ko-Fei LIU (National Taiwan University, Chinese Taipei)

Eileen MCSAVENEY (Earth Science Editor, New Zealand)

Mauri MCSAVENEY (GNS Science, New Zealand)

Alexander STROM (JSC Hydroproject Institute, Russia)

Binod TIWARI (California State University, Fullerton, USA)

Satoshi TSUCHIYA (Shizuoka University, Japan)

Fawu WANG (Shimane University, Japan)

Local Programme Committee

Jianping CHEN (Jilin University, China)

Xiaotao CHENG (Hydraulic Research Institute, Ministry of Water Resources)

Peng CUI (Institute of Mountain Hazards and Environment, CAS)

Jianqiang GUO (Center for Hydrogeology and Environmental Geology Survey, CGS)

Ziye HAN (Institute of Geophysical and Geochemical Exploration, CAGS)

Ruilin HU (Institute of Geology and Geophysics, CAS)

Shiyou HU (Center of Geological Hazard Prevention, CGS)

Xiewen HU (Southwest Jiaotong University, China)

Xinli HU (China University of Geosciences)

Weigun JIN (Wuhan Center of Geological Survey, CGS)

Ken HO (Hong Kong Geotechnical office, Hong Kong, China)

Shihai LI (Institute of Mechanics, CAS)

Xiao LI (Institute of Geology and Geophysics, CAS)

Zhiheng LI (Gansu Province Institute of Geo-Environmental Monitoring)

Handong LIU (University of Water Resources and Electric Power of North China)

Guangze PENG (Bureau of Land Resources and Housing Management of Chongqing)

Jianbing PENG (Chang'an University, China)

Jianping QIAO (Institute of Mountain Hazards and Environment, CAS)

Quitin Z. Q. YUE (Hong Kong University, China)

Wei SHAN (Northeast Forestry University, China)

Yuequan SHANG (Zhejiang University, China)

Bin SHI (Nanjing University, China)

Jinzhong SUN (China University of Geosciences)

Huiming TANG (China University of Geosciences)

Li WAN (China University of Geosciences)

Enzhi WANG (Tsinghua University)

Baoping WEN (China University of Geosciences)

Faquan WU (Institute of Geology and Geophysics, CAS)

Qiang WU (China University of Mining and Technology)

Shuren WU (Institute of Geo-mechanics, CAGS)

Qiang XU (Chengdu University of Technology)

Maosheng ZHANG (Xi'an Center of Geological Survey, CGS)

Yongshuan ZHANG (Institute of Geo-mechanics, CAGS)

Wanmo ZHENG (Chengdu Center of Geological Survey, CGS)

GENERAL THEME AND SESSIONS

General Theme of the Forum

Landslide Risk Mitigation: Toward a Safer Geo-Environment

Plenary Sessions

9:00-17:30 June 3 (Tuesday)

- 1. Opening Session: Welcome Addresses, and Greetings from relevant organizations
- 2. High-Level Panel Discussion to create a safer geo-environment
- 3. Conferment ceremony for World Centers of Excellence on Landslide Risk Reduction 2014-2017 and IPL Award for Success 2011-2014
- 4. Plenary Lectures "Progress in Landslide Science"
 - Runqiu HUANG (National Key Laboratory of Geological Hazards and Environment Protection, China)
 - Progress in Large-scale Landslide Studies in China
 - Farrokh NADIM (International Centre for Geohazards (ICG), Norway) Progress in Living with landslide risk in Europe
 - Rex BAUM (U.S. Geological Survey, USA)
 Progress in Regional landslide hazard assessment
 - Kyoji SASSA (International Consortium on Landslides, Japan) Progress in Landslide Dynamics

Discussion and remarks: Luciano PICARELLI.

14:00-17:00 June 6 (Friday)

- 1. Round table discussion "Major achievement in WLF3 and development toward WLF4"
- 2. Closing Session: Speech by the new President of ICL
- 3. Presentation of 2014 Varnes Medal, 2013 Best Paper Award, and Certificates to leaders of New IPL Projects and new ICL members and Welcome to WLF 4 in 2017

Parallel Sessions

Sessions	Conveners/Chairs/Session editors
A. SPECIAL SESSIONS	
A1. International Programme on	
Landslides (IPL Projects and	Badaoui ROUHBAN (France/Lebanon), Matjaz MIKOS
WCoEs). Each project and	(Slovenia), Irasema AKCANTARA-AYALA (Mexico),
WCoE may organize sessions	Xiaochun LI (China)
independently or jointly.	
A2. Thematic and regional	Kaoru TAKARA (Japan), NMSI ARAMBEPOLA

_		
networks on landslides	(Thailand), Renato de LIMA (Brazil), Snjezana	
Each network may organize	MIHALIC-ARBANAS (Croatia), Fawu WANG	
sessions independently or jointly.	(Japan/China)	
A3. Policy, legislation and guidelines on landslides	Salvano BRICENO (Venezuela), Peter BOBROWSKY (Canada), Che HASSANDI (Malaysia), See-Sew GUE (Malaysia)	
A4. Climate & landuse changes' impact on landslides	Vit VILMEK (Czech), Wolfgang EDER (Germany), Jerome V. De GRAFF (USA), Srikantha HERATH (UNU/Sri Lanka), Mike WINTER (UK)	
A5. Recognition and mechanics of Landslide	Luciano PICARELLI (Italy), Biljana ABOLMASOV (Serbia), Runqiu HUANG (China)	
A6. Risk controlling on landslides for key facilities and urbanization	Yueping YIN (China), Leonardo CASCINI (Italy), Ikuo TOWHATA (Japan)	
B. SESSIONS FOR METHODS (OF LANDSLIDE STUDIES	
B1. Physical modeling and material testing	Binod TIWARI (USA/Nepal), Baoping WEN (China), Yasuhiko OKADA (Japan), Virajh DIAS (Sri Lanka)	
B2. Numerical simulation	Marc-André BRIDEAU (New Zealand/Canada), Ko-Fei LIU (Chinese Taipei), Giovanni BARLA (Italy), Akihiko WAKAI (Japan)	
B3. Remote sensing	Vern SINGHROY (Canada), Yang HONG (USA), Javir HERVAS (Italy/EC), Nicola CASAGLI (Italy)	
B4. Hazard mapping	Rex BAUM (USA), Toyohiko MIYAGI (Japan), Saro LEE (Korea), Oleksandr M. TROFYMCHUK (Ukraine)	
B5. Monitoring, prediction and warning of landslides	Željko ARBANAS (Croatia), Byung-Gon CHAE (Korea), Paolo TOMMASI (Italy), Ziaoddin SHOAEI (Italy), Faisal FATHANI (Indonesia)	
B6. Risk assessment	Huabin WANG (China), Rejean COUTURE (Canada), Jordi COROMIMAS (Spain), Cees Van WESTEN (Netherland), Hormoz MODARESSI(France)	
B7. Remedial measures & prevention works	Rolf KATZENBACH (Germany), Mihail POPESCU (USA), Kiril ANGELOV (Bulgaria)	
B8. Risk reduction strategy	Farrokh NADIM (Norway), Surya PRAKASH (India), Thomas GLADE (Austria), Irasema-Akcantara-AYALA (Mexico), S. H. TABATABAEI (Iran)	
B9. Inventory and database	Snježana MIHALIĆ ARBANAS (Croatia), Candan GOKCEOGLU (Turkey), Marko KOMAC (Slovenia), Gabriel LEGORRETA PAULIN (Mexico)	
B10. Capacity development for	Dwikorita KARNAWATI (Indonesia), NMSI	
landslide mitigation	ARAMBEPOLA (Thailand), Alexander STROM (Russia),	

	Kaoru TAKARA (Japan), Surya PRAKASH (India)	
C. SESSIONS FOR TARGETED LANDSLIDES		
C1. Debris flows	Peng CUI (China), Giovanni CROSTA (Italy), Leonardo CASCINI (Italy), Tim DAVIES (New Zealand)	
C2. Rockslides/Rockfalls	Simon LOEW (Switzerland), Mauri MCSAVENEY (New Zealand), Michel JABOYEDOFF (Switzerland), Jan KLIMES (Czech), Baolin WANG (Canada)	
C3. Earthquake-induced landslides	Kazuo KONAGAI (Japan), Hideaki MARUI (Japan), Mohammadreza MAHDAVIFAR (Iran), Gabrielle SCRASCISA-MUGNOZZA (Italy), Randall JIBSON(USA)	
C4. Rain-induced landslides	Hiroshi FUKUOKA (Japan), Jose CEPEDA (Norway),Renato de LIMA (Peru), Hirotaka OCHIAI (Japan), Fausto GUZZETTI (Italy), Lino VERSACE (Italy)	
C5. Landslides in cultural/natural heritage sites	Claudio MARGOTTINI (Italy), Vit VILIMEK (Czech), Jan VLCKO (Slovakia), Filippo CATANI (Italy)	
C6. Landslides in urban areas	Jose Chacon (Spain), Rejean COUTURE (Canada), Valentina SVALOVA (Russia), Raul CARRENO (Peru), Igwe OGBONNAYA (Nigeria), Shu-Hei Mak (Hong Kong, China)	
C7. Landslides in cold regions	Ying GUO (China), Mariana LEIBMAN (Russia), Marten GEERTSEMA (Canada), Sumio MATSUURA (Japan)	
C8. Landslides in coastal and submarine environments	Michal STRASSER (Switzerland), Yasuhiro YAMADA (Japan), Roger URGERES (Spain), Yonggang JIA (China)	
C9. Natural dams and landslides in reservoirs	Alexander STROM (Russia), Fawu WANG (Japan/China) Hans Balder HAVENITH (Belgium), Oliver KORUP (Germany)	
D. SIDE EVENTS		
D1. Student session (Students are invited to promote cooperation and to create network. Professors are invited to particiate in discussions.)	Bin HE (Japan/China), Chunjiao WANG (China), Sangjun IM (Korea), Oleg ZERKAL (Russia), Dwikorita KARNAWATI (Indonesia)	
D2. Landslide teaching tool (Potential contributors are invited for strengthening of practical teaching tools)	Kyoji SASSA (Japan), Ko-Fei LIU (Chinese Taipei), NMSI ARAMBEPOLA (Thailand), Fausto GUZZETTI (Italy), Osamu NAGAI (Japan), Bin HE (Japan/China)	

D3. Dialogues on country landslide	
issues	Srikantha HERATH (UNU/Sri Lanka), Hiromitsu
(Officers and leaders from	YAMAGISHI (Japan), Luis EVELINE (Honduras), Pavle
governments, city offices, agencies,	Kalinić (Croatia), Saowanee PRACHANSRI (Thailand),
institutes, and universities are	Dangsheng TIAN (China), Adil NEZIRAJ (Albania), Mohd
invited to exchange their	Jamaludin Md. Noor (Malaysia), Madhav KARKI
experiences and consult with	(ICIMOD/Nepal), S. DIOP (South Africa)
experts.)	1 //
D4. SATREPS Project	
"Development of Landslide risk	
assessment technology in Viet	
Nam" (Researcher and engineers	Kyoji SASSA (Japan), Van Tien DINH (Vietnam),
are invited to develop landslide risk	Toyohiko MIYAGI (Japan), Hirotaka OCHIAI (Japan), Do
assessment technology suitable for	Minh DUC (Vietnam) and others
Viet Nam and Greater Sub-region	
countries.)	
D5. Inter-Graduate School	
Program for Sustainable	
Development and Survivable	
Societies (GSS), Kyoto University	
(Those who are willing to	Hiroshi FUKUOKA (Japan), Kaoru TAKARA (Japan) and
contribute to the education for	others
"sustainable development and	
survival societies" through natural	
and man-made disasters and	
environmental degradation are	
invited.)	

CONGRESS SCHEDULE

Duration: 2-6 June 2014

Programs: Refer to the schedule table for the details.

Date	Time	Content		Remarks
	09: 00-12: 00	The 13 th Council of ICL	On-site	
2 June	13: 30-17: 00	The 9 th Global Promotion Committee Forum of IPL	Registration	
09: 00-10: 00		Opening Ceremony		
	10: 00-10: 20	Coffee Break		
3 June	10: 20-12: 00	High-Level Panel Discussion toward a safer geo-environment		
	12: 00-12: 15	Recognition of World Centers of Excellence 2014-2017 and IPL Award for Success		

	14: 00-17: 30	Plenary Lectures "Progress in Landslide Science"
	18: 00-20: 00	Forum Banquet
		Special Sessions
4 - 5	08: 30-17: 30	Sessions for Methods of Landslide Study
June	08. 30-17. 30	Sessions for Targeted Landslides
		Side Events
	08: 30-12: 00	Parallel Sessions (to be continued)
	14: 00-15: 30	Round table discussion "Major achievement in WLF3
		and development toward WLF4"
6.7		Closing Ceremony
6 June	15: 30-17: 00	Speech by a new President of ICL
		2014 Varnes Medal and 2013 Best Paper Award
		Certificates to New IPL Project leaders and new ICL
		members
		Welcome to 4 th WLF 2017

CONGRESS VENUE

China National Convention Center

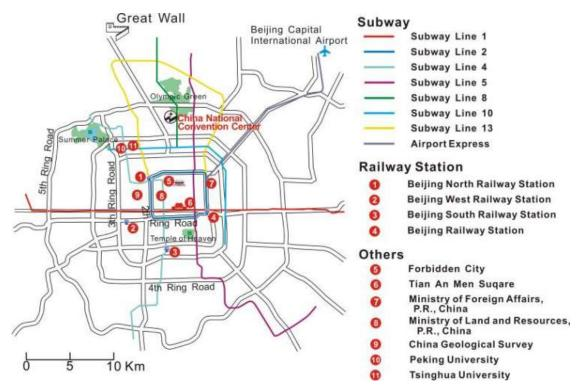
Address: No.7 Tianchen East Road, Chaoyang District, Beijing, China, 100105

Tel: +86-10-84373300 Fax: +86-10-84370387

Website: www.cnccchina.com
E-mail: cncc@cnccchina.com</br/>



China National Convention Center



Location map of China National convention Center

From 2 to 6 June, 2014, the registration area will be available in the viewing hall at the north side of the 3rd Floor of the National Convention Center.

WORKING LANGUAGE

Official Languages for the Forum: English

SUBMISSION OF PRELIMINARY REGISTRATION FORM AND FULL PAPERS

A registration form and a full paper template are uploaded in the WLF3 web site (www.wlf3.org). The filled preliminary registration forms and full papers should be submitted on-line. The preliminary registration should be submitted by May 31, 2013. Based on this information, technical sessions may be reorganized to accommodate those papers. The deadline of submission of full paper is August 31, 2013.

Submitted full papers will be peer reviewed with opportunity of revision. Notice of papers accepted for publication will be sent by the end of 2013.

Authors should declare that each paper submitted to WLF3 has not been published elsewhere. On submitting the paper, authors should provide their address and e-mail, as well as suggesting 1~3 reviewers (name, address and e-mail) to assist the session conveners and the Organizing Committee. Authors will maintain responsibility for paper content, however, the Editorial Committee reserves the

right for literary editing.

The paper title should be no more than 20 words and the number of the authors, no more than 6. The abstract should be within 300 words, with 3-7 key words. The length of regular papers should be 4 or 6 printed pages formatted according to in the Template. The paper length for a keynote lecture in parallel sessions is $10\sim12$ pages.

POSTER PRESENTATION

As an important and useful format for display and exchange of scientific results, every participant performing the poster presentation will be provided with a specific display venue for one day. All poster papers must be in English with character size no smaller than 50 points and with the poster size of no more than 0.8 m×1.2 m. All figures, photographs, and diagrams to be used for poster presentation must be clearly discernible and tidy. The author is required to be present at the specific time in order to take part in the discussion and exchange views with other colleagues.

EXHIBITIONS

Exhibitions include achievement exhibits and business exhibits

Achievement Exhibitions

- Important discoveries
- New theories, new technologies and new methods
- Achievements of key research projects
- Achievements of key engineering projects and their social, economic and environmental benefits

Business Exhibitions

Professional equipment, geological apparatus, project proposals for investment, tourism resources introduction and tourism products will be on display.

Exhibition Means

The exhibit can be graphs, tables, photos, videos, and models. Each exhibit booth, with an area of 3m×3m will be charged 15, 000 RMB.

Exhibition Requirements

Those who want to participate in the exhibition should submit the exhibit application form before February 10, 2014, attached with the exhibit content. Before March 31, 2014, an exhibition plan or layout should be reported to the Secretariat via E-mail, at the same time, the exhibit fee should be remitted to the designated account. Each exhibit booth will be displayed in the unified form of printing and arrangement as the requests of the secretariat. The congress organizer will provide for the convenience for those who participate in the exhibits, however all expenses will be charged to the participant himself.

Exhibition Venue

The exhibition venue is located at the Exhibition Hall at the north side of the 3rd Floor of the National Convention Center.

ACCOMMODATION

The China National Convention Center has convenient nearby communications and accommodation. It is situated in the center of the area of the Beijing Olympic Park, next to the Bird's Nest and Water Cube, main stadiums for the Olympic Game in 2008.

Some hotels around the China National Convention Center are recommended

Class	Website	
5star	www.crowneplaza.com/beijingwuzhou	
4star	www.cnssgrandhotel.com	
4star		
3star	www.huiyuangongyu.com.cn	
	5star 4star 4star	

POST-FORUM FIELD TRIPS

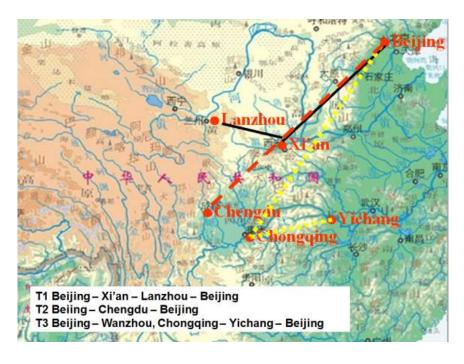


Fig. 1 Routes of post-forum field trips

- T1: Loess landslides and their prevention in Northwestern China (Beijing—Xi'an—Lanzhou—Beijing)
- T2: Catastrophic landslides triggered by the Wenchuan Ms 8.0 Earthquake and post-earthquake recovery (Beijing—Chengdu—Beijing)

T3: Landslide Prevention and Early Warning at the Three Gorges Reservoir (Beijing—Wanzhou—Yichang—Beijing)

All trips will take 5 full days, i.e. first half day to destination, the last half day to go back, and other three days and two half days for visiting landslide sites and sightseeing.

T1: Loess landslides and their prevention in Northwestern China (Beijing —Xi'an —Lanzhou —Beijing).

(1) Time & Route Arrangement

Overall Plan: The trip will be from June 7 to June 11. You will travel by air between Beijing, Xi'an and Lanzhou cities. Transportation within these cities and their surrounding areas will be by bus. Overall Route: Beijing-Xi'an-Lanzhou-Beijing



Fig. 2 The 20.56 million m3 Gaolanshan landslide located on the southern side of Lanzhou City (T1) It consists of three sub-landslides, with multiple layers and multiple activities. The slope height is about 600 m and landslides endanger the district below it.



Fig. 3 The Heifangtai loess landslide cluster of Yongjin County, Gansu Province (T1)

Landslides are located on the right bank IV terrace of the Yellow River 100-133 m high along the margin of a loess tableland extending 10.7 km in E-W direction and 13 km in S-N direction. 35 loess and loess-bedrock landslides affect a total area of 13.7 km 2 , and have a total volume of 46 million m 3 .

T1 Detailed schedule & survey contents

Date	Time	Content		
	8: 00-13: 00	Beijing-Xi'an, accommodate in Xi'an Hotel		
7 June	13: 00-14: 00	Lunch		
	14: 00-19: 00	Visit the Dayanta Plaza and its surroundings, as well as Datang		
/ June	14. 00-19. 00	Furong Park by bus		
	19: 00-21: 00	Visit the Bell Tower and the Drum Tower by bus, taste the Hui		
	17. 00-21. 00	cuisine		
	7: 00-7: 30	Breakfast		
	7: 30-12: 00	Visit to the Cuihuashan rock avalanches by bus		
8 June	12: 00-12: 30	Lunch		
o June	12: 30-18: 00	Visit the loess landslides in Bailuyuan by bus		
	18: 00-19: 00	Dinner		
	19: 00-22: 00	Free activities		
	7: 30-8: 00	Breakfast		
	8: 00-12: 00	Visit Lishan and Mingsheng Palace Landslide by bus		
	12: 00-13: 00	Lunch		
9 June	13: 00-18: 00	Visit The Terracotta Warriors by bus		
	18: 00-19: 00	Dinner		
	19: 00-20: 00	Transfer to the airport		
	21: 40-22: 40	Xi'an-Lanzhou, accommodate in a hotel		
	8: 30-9: 00	Breakfast		
	9: 00-11: 00	From Lanzhou to the Heifangtai landslides by bus		
10 June	11: 00-16: 00	Visit the Heifangtai landslides and field scientific observation base		
	16: 00-18: 00	From Heifangtai to Lanzhou by bus		
	18: 00-19: 00	Dinner		
	19: 00-21: 00	The Yellow River sightseeing		
	7: 30-8: 00	Breakfast		
	9. 00 12. 00	Visiting landslides surrounding the Lanzhou City		
11 Juna	8: 00-12: 00	(such as Gaolanshan Landslide)		
11 June	12: 00-13: 00	Lunch		
	13: 00-14: 00	Transfer to the airport		
	15: 45-17: 55	Lanzhou-Beijing		
1. The share is been done magnetic formation. A direct want words and that the time 1. If				

- 1. The above is based on present information. Adjustment may be made at that time when the timetable of the carriers is changed.
- 2. The accommodation and dinner can finally be decided after consulting local travel agencies.
- 3. The cost is assessed by considering some uncertainties including inflation.

(2) T1 Field Trip Contact Persons

Xiaochun LI

Address: No. 45, Fuwai Road, Xicheng District, Beijing 100037

China Geological Survey

Telephone: +86-189-1089-7558 E-mail: lxiaochun@cgs.gov.cn

• Wei HU

Address: No. 438, Youyi Road, Xi'an, Shaanxi 710054

Xi'an Center of China Geological Survey

Telephone: 136 6922 6070

E-mail: whwhuhw@hotmail.com

T2: Catastrophic landslides triggered by the Wenchuan Ms 8.0 Earthquake and post-earthquake recovery (Beijing—Chengdu—Beijing).

(1) Time & Route Arrangement

Overall Plan: The trip will be from June 7 to June 11. You will travel by air between Beijing and Chengdu. Transportation within these cities and their surrounding areas will be by bus.

Overall Route: Beijing-Chengdu-Beijing




Fig. 4 Disaster in Beichuan town where landslides triggered by the Wenchuan Ms 8.0 earthquake caused thousands of deaths (T2)



Fig. 5 Prevention measures undertaken in 2012 to reduce the debris flows hazard after the 2008 Wenchuan Earthquake (T2).

T2 Detailed schedule & survey contents

Date	Time	Content
		From Beijing to Chengdu City by Air.
	8: 00-11: 30	From Shuangliu International Airport to Tibet Hotel in Chengdu city
	8. 00-11. 30	by bus.
		Logistics support by Chengdu Center of CGS
	12: 00-14: 00	Tibet Hotel, lunch and break
7 June	14: 20 17: 20	By bus from Tibet Hotel to JinSha Heritage Site (Museum) and have
7 June	14: 30-17: 30	a culture visit about Ancient Shu.
	17: 30-18: 30	From JinSha Heritage Site (Museum) to Shunxing old tea-house by
		bus.
	18: 30-20: 30	Visit Shunxing old tea house, have dinner and a taste on Sichuan
		traditional culture such as Sichuan opera and Face-changing
	Overnight accomm	odation at Tibet Hotel in Chengdu
	8: 00-10: 00	From Tibet Hotel –Yingxiu town by bus
		Visit Yingxiu town, have the field trips on Museum of Yingxiu
8 June	10: 00-12: 00	earthquake memorial site and debris flow prevention works in
		Hongchun gully.
	12: 00 14: 00	From Yingxiu to Dujiangyan city by bus and have lunch at
	12: 00-14: 00	Dujiangyan city.

	1				
	14: 30-17: 30	Visit Dujiangyan Scenic Area.			
	17: 30-18: 30	From Dujiangyan city to Tibet Hotel in Chengdu by bus.			
	Overnight accomm	modation at Tibet Hotel in Chengdu			
	7: 00-10: 00	Tibet Hotel- Museum of Beichuan earthquake site By bus to Museum of Beichuan earthquake site			
	10: 00-11: 30	Museum of Beichuan earthquake site Field trips on earthquake triggered landslide sites of late Beichuan county			
	11: 30-13: 00	New Beichuan county By bus to new Beichuan county and have lunch			
9 June	13: 00-15: 00	New Beichuan county - Wenjiagou rockslide, Mianzhu city By bus from new Beichuan county to Wenjiagou rockslide, Mianzhu city			
	15: 00-17: 00	Wenjiagou rockslide, Mianzhu city Field trip			
	17: 00-18: 30	Wenjiagou rockslide- Mianzhu city By bus to Mianzhu city and have Dinner at Jiannanchun Hotel, Mianzhu city			
	Overnight accommodation at Jiannanchun Hotel, Mianzhu city				
	8: 00-11: 30	From Mianzhu city –Gaochuan town, Anxian county by bus. Lunch.			
	12: 00-15: 00	Field trip to Daguangbao Landslide, Anxian county.			
10 June	15: 30-18: 30	From Daguangbao Landslide, Anxian county to Tibet Hotel by bus.			
	18: 30-19: 30	Dinner in Tibet Hotel.			
	Overnight accommodation at Tibet Hotel in Chengdu				
11 June	9: 30-11: 00	From Tibet Hotel to Shuangliu International Air port by bus. Logistics support by Chengdu center of CGS.			
	12: 00-14: 35	Chengdu-Beijing By air			
-					

(2) T2 Field Trip Contact Persons

① Xiaochun LI

Address: No. 45, Fuwai Road, Xicheng District, Beijing 100037

China Geological Survey
Telephone: 189 1089 7558
E-mail: lxiaochun@cgs.gov.cn
② Hua GE; Wamo ZHENG

Address: No.2, Beisanduan, Yihuan Road, Chengdu, 610081

Chengdu Center of China Geological Survey

Telephone: 13550137659

E-mail: cdzwanmo@cgs.gov.cn

T3: Landslide Prevention and Early Warning at the Three Gorges Reservoir (Beijing—Wanzhou—Yichang—Beijing)

(1) Time & Route Arrangement

Overall Plan: The trip will be from June 7 to June 11. You will travel by air from Beijing to Wanzhou, Chongqing and from Yichang near dam site to Beijing. Transportation within these cities and their surrounding areas will be by ship and bus.

Overall Route: Beijing-Wanzhou (Chongqing)-Yichang (Dam Site)-Beijing



Fig .6 Relocated Wushan town built on a slope where landslides have been controlled (T3) Former town is under water.



Fig. 7 Slope at the Three Gorges after the Reservoir filling in 2012 (T3)

T3 Detailed schedule & survey contents

Date	Time	Content		
	11: 00	Go to Wangzhou International Hotel by bus		
7 th Jun.	12: 00	Lunch in the hotel		
	14: 30-17: 00	Visit Wangzhou relocated city & landslide prevention project		
	18: 00	Dinner in the hotel		
	7: 00-7: 30	Breakfast in Wangzhou International Hotel		
oth r	8: 00-11: 30	Go to Fengjie county by ship Visiting Baota landslide & Fengbaoling Landslide		
8 th Jun.	11: 30	Lunch in Fengjie County		
	14: 30-17: 00	Visiting Baidi Castle		
	17: 30-18: 00	Dinner in Fengjie Poem City Hotel		
	7: 00-7: 30	Breakfast in Fengjie Poem City Hotel		
	8: 00-11: 30	Visting Qu Gorge, Wushan geologic hazard monitoring prewarning station, Gongjiafang rockfall, Wangxia rockfall, Jianchuandong dangerous rockmass, Shenny Peak & Jiandao Peak		
9 th Jun.	12: 00-13: 30	Lunch in Qingshi		
<i>y</i> 0 mii.	13: 30-14: 30	Visiting Wu Gorge by ship to Badong county		
	15: 00-15: 30	Checking in Badong Hotel of Pageran Beach		
	15: 30-17: 30	Visiting Badong County & Taijitou new site		
	18: 00	Dinner in Hotel of Pageran Beach		
	7: 00-7: 30	Breakfast in Hotel of Pageran Beach		
	8: 00-12: 30	Visiting Huanglashi landslide & Shuping landslide & Qianjiangping landslide		
10 th Jun.	12: 30-13: 30	Lunch in Shazhenxi county		
	14: 00-17: 00	Visiting Xiling Gorge Xintan Landslide & Lianziya Dangerous rockmass		
	17: 30	Dinner in Three Gorge Project Hotel		
	7: 30-8: 00	Breakfast in Three Gorge Project Hotel		
	8: 30-11: 00	Visiting Three Gorges Great Dam		
11 th Jun.	12: 00-13: 00	Lunch		
	14: 20-15: 20	Field Survey Summary in the Hotel		
	15: 40-16: 40	to Three Gorges Airport		

(2) T3 Field Trip Conference Contact Persons

• Xiaochun LI

Address: No. 45, Fuwai Road, Xicheng District, Beijing 100037

China Geological Survey
Telephone: 189 1089 7558
E-mail: lxiaochun@cgs.gov.cn
Lide CHEN; Bolin HUANG

Address: No. 69, Guanggu Road, Wuhan City, Hubei 430225

Wuhua Center of China Geological Survey

Telephone: 15071118160

E-mail: hbolinjlcd@yahoo.com.cn

CONFERENCE FEE

1. Registration Fee

	Before January 1, 2014	Before March 1, 2014	After June 1, 2014
Registration Fee	3000 RMB	3200 RMB	3500 RMB
Student Registration Fee	1000 RMB	1200 RMB	1500 RMB
Banquet	300 RMB	400 RMB	500 RMB

Accepted papers are planned to be published in several volumes of full color books. One volume of full color book will be provided to all participants. One copy of parallel session volumes will be provided to each corresponding author free of charge. Tea, coffee, and desserts are provided free. Lunch is not included.

2. Exhibit booth Fee

Before January 1, 2013	Before March 1, 2014	After June 1, 2014
13, 000 RMB	14, 000 RMB	15, 000 RMB

Poster exhibition for paper is free.

3. Post Forum Trip Fee

The price is around 4000 RMB per person for five days, including dinners, hotel, traffic tools, tickets for famous scenic sites; price of return air ticket from Beijing to destination of the route is not included.

ON-LINE REGISTRATION

To register to the WLF3, it is strongly recommended to fill in the electronic form available on the website at http://www.wlf3.org. If you cannot access the internet, please complete the form attached to this announcement using block letters and send it by mail or fax to the Secretariat. Please be aware of the deadline for the registration and remit the registration fee in time.

METHOD OF PAYMENT

All payments, including registration fee, accommodation fee, Post-Congress field trip fee, banquet fee and lunch fee as well, must be by bank draft or bank transfer remitted to the following account.

Remittance for overseas participants

Intermediary Bank's Name: CITIBANK, N.A., NEW YORK, NY

SWIFT: CITIUS33

Beneficiary's Bank's Name: BANK OF BEIJING

SWIFT: BJCNCNBJ CHIPS ID: 390617

Benificiary: China Star Ltd. 01090332001420105001100

Remittance for domestic participant

Account name: China Star Ltd.

Bank: Bank of Beijing Jiuxianqiao branch Account No.: 01090332000120109048835

Cancellation and refund

Any cancellation should be informed to the Secretariat in writing beforehand. 100% of registration fee will be refunded in the case of cancellation application is received by the secretariat before January 31, 2014, 70% of registration fee refunded before March 31, 2014 and 50% of registration fee refunded before May 15, 2014. No refunds can be made for the registration fees after May 15, 2014.

Travel Insurance and Medical Service

The WLF3 Congress Organizing Committee will not be responsible for any accident or injury that may happen to the participants during the congress and the excursions. Participants are encouraged to buy personal travel insurance before leaving home.

Participants are responsible for their own cost of medical care. If you do not have the type of insurance that will cover the cost of any medical attention you may need while in China, you should arrange for a short-term policy before leaving home. You should also be sure to bring an adequate supply of any medication you take regularly, and bring the prescriptions written in English for medications. The Congress organizing Committee will offer a simple medical service during the congress, but all the expenses will be charged to the participant.

CORRESPONDENCE ADDRESS

Secretariat for WLF3

China Institute of Geo-Environment Monitoring, CGS

No. 20, Dahuisi Road, Haidian District Beijing, China 100081

For requests about abstract/paper submission, scientific and other academic issues please contact to:

E-mail: secretariat@wlf3.org, Website: www.wlf3.org

Tel.: +86-10-62137033, +86-10-58584527, +86-10-62157235

Fax: +86-10-62137033, +86-10-62157235

Contact persons:

Yueping YIN (<u>vyueping@wlf3.org</u>), Xiaochun LI (lxiaochuan@wlf3.org)

Yongqiang XU (xuyongqiang@wlf3.org), Wenpei WANG (<u>wangwenpei@wlf3.org</u>)

Bin HE (hebin@wlf3.org)